

#### **Contents**

5 6 7 8
6
7
8
9
0
12
2
2 3 4
4
5
67
8
9
0
1
1 2



# Your natural habitat



Being in the middle of the UK's National Forests provides a beautiful and natural barrier to the world, ensuring that on our sites you're able to disconnect from the mania of modern life and reconnect with what is really important... your natural habitat and each other.

We have 16 campsites in some of the most beautiful parts of the UK, all in the heart of Forestry Location woodland. You'll find a range of stunning locations, from the wild Scottish Highlands to the unspoilt woodlands of the New Forest.

In 2020, we are excited to welcome our brand new campsite, Sherwood Pines in Nottinghamshire to our collection.

Wherever you decide to pitch up and make your camping memories, don't forget to check our website (or sign up to our emails!) for some fantastic offers available throughout the year.





## **Hollands Wood**

New Forest, Lyndhurst Road, Brockenhurst, Hampshire SO42 7QH

This is one of our largest sites, set in 22 hectares of gorgeous oak woodland and bordered by exquisite heathland. The campsite offers direct access to the forest via its numerous walking and cycling paths.

It's a family-friendly campsite and popular with groups of all ages. There is no electricity, but there are three toilet and shower blocks, disabled facilities, baby wash and changing areas and a dog shower.

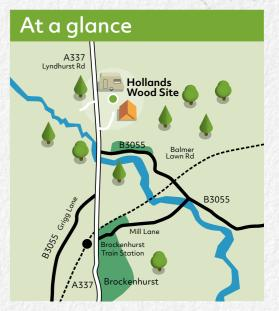
Next door to the site you'll find the idyllic picnic site at Balmer Lawn. Sat on the Lymington River, it's a popular choice for both visitors and residents alike. And just a ten-minute stroll away is Brockenhurst village where a range of pubs, cafés, shops and restaurants provide all the essentials you need.

Please note: Do not use postcode for SatNav directions. Grid Ref: OS 303034.

Organic toilet fluid is essential at this site.

Rock pegs recommended.

New Forest ponies and livestock roam freely at this site.



Site Tel: 01590 622967 SiteSeeker Map Grid Ref: X8 SatNav POI: 50.829241, -1.571802

Site Open: 02/04/20 – 28/09/20









#### Setthorns

New Forest, Wootton, New Milton, Hampshire BH25 5WA

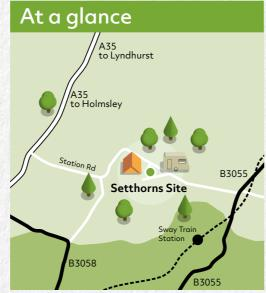
Nestle yourself among grand oak and pine woodland for a true sense of seclusion. With the site's peaceful nature, it's no surprise that there's an abundance of wildlife, including free roaming ponies and deer.

Setthorns is ideally located for walkers and cyclists, with many routes going directly from the site.

Open all year round, Setthorns can be enjoyed throughout the seasons, from the golden hues of autumn through to the warmth of the summer months.

Please note: This is a limited facility site, so it's essential to bring your own chemical toilet.

Owners of very large units are advised to call the site before booking.



Site Tel: 01590 681020 SiteSeeker Map Grid Ref: Y8 SatNav POI: 50.80234167, -1.627531667

Site Open: All year Pitches: 235





# Holmsley

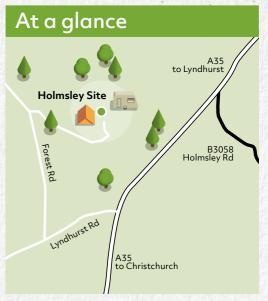
New Forest, Forest Road, Thorney Hill, Bransgore, Christchurch, Dorset BH23 7EQ

A site steeped in history, based around an old airfield on the edge of the New Forest. Just next door to Holmsley there is a large picturesque heathland, with ponies grazing and plenty of walking and cycling paths to enjoy.

The site has a shop offering groceries, camping essentials and a limited take-away service. There is room for RV units and a dedicated rally field for groups.

Holmsley also benefits from electric pitches and toilet and shower facilities.

Please note: Rock pegs are recommended and use postcode BH23 8EB for your SatNav.



Site Tel: 01425 674502 SiteSeeker Map Grid Ref: Y8 SatNav POI: 50.792885, -1.705375

**Site Open:** 02/04/20 – 02/11/20







## Roundhill

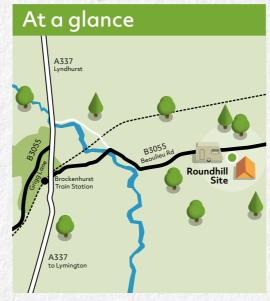
New Forest, Beaulieu Road, Brockenhurst, Hampshire SO42 7QL

Revel in the freedom of the wide open green spaces. This heathland site sits on the southern edge of the National Park and is bordered by glorious green woodlands.

The spacious nature of the site makes it perfect for couples and families and those who want plenty of grassy areas for the young ones to play. There is easy access to a network of cycle paths that run throughout the forest and fishing is available at nearby Hatchet Pond.

Although there is no electricity on the site, there are toilet and shower blocks as well as washing-up facilities. A dog shower and baby changing facility are also available. Larger organised groups can be accommodated on the separate rally field that can cater for up to 60 pitches.

Please note: New Forest ponies and livestock roam freely at this site.



Site Tel: 01590 624344 SiteSeeker Map Grid Ref: X8 SatNav POI: 50.82114833, -1.534923333

**Site Open:** 02/04/20 – 28/09/20

Pitches: 600





# Aldridge Hill

New Forest, Brockenhurst, Hampshire SO42 7QD

Bordered by Blackwater Stream and Ober Water, this idyllic site is right in the midst of nature and offers a close view of free roaming ponies, cattle and donkeys.

Explore the many tranquil cycle paths during the day, or soak up breath-taking sunsets and enjoy stargazing as night falls.

Please note: This is a limited facility site with no toilets, showers, electricity or hardstanding so your own chemical toilet is essential.

Although there is no shop onsite, Brockenhurst village is just 2 miles away.

New Forest ponies and livestock roam freely at this site.

# Aldridge Hill Site B3055 Rhinefield Road Road A337 From Lyndhurst A337 A337 A337

Site Tel: 01590 623152 SiteSeeker Map Grid Ref: X8 SatNav POI: 50.822243, -1.5971

Site Open:

22/05/20 - 01/06/20 25/06/20 - 07/09/20





#### Ashurst

New Forest, Lyndhurst Road, Ashurst SO40 7AR

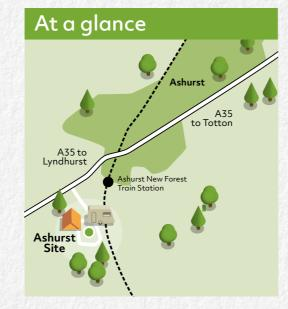
Offering direct routes to the New Forest through cycle and footpaths, this site provides the perfect base for exploring and enjoying the wildlife, with New Forest ponies and deer visiting during quieter times.

Ashurst and Lyndhurst villages are nearby, as well as a train station with direct trains to London and Bournemouth.

Please note: Only assistance dogs allowed.

There are no electric hook-ups, however, there are toilets, a shower block and a launderette.

New Forest ponies and livestock roam freely at this site.



Site Tel: 02380 292097 SiteSeeker Map Grid Ref: X8 SatNav POI: 50.889452, -1.530129

Site Open: 02/04/20 - 28/09/20

Pitches: 280

#### Your natural habitat



# **Denny Wood**

New Forest, Beaulieu Road, Lyndhurst SO43 7FZ

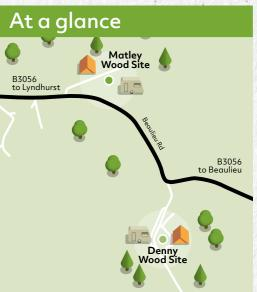
Sitting in a perfectly secluded spot of the New Forest, England's largest ancient woodland, is Denny Wood campsite.

A haven for nature lovers and a peaceful retreat for holidaymakers, Denny Wood absorbs life's worries and replaces them with only the best feelings.

Please note: This is a limited facility site with no toilets or showers, so your own chemical toilet is essential.

Only assistance dogs allowed on this site due to ground nesting birds.

New Forest ponies and livestock roam freely at this site.



Site Tel: 02380 293144 SiteSeeker Map Grid Ref: X8 SatNav POI: 50.86117, -1.526756

Sites Open: 02/04/20 - 28/09/20





# **Matley Wood**

New Forest, Beaulieu Road, Lyndhurst SO43 7FZ

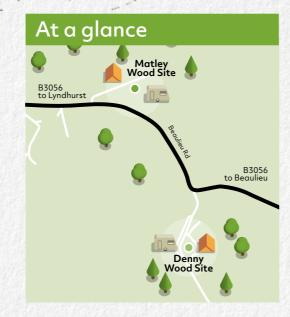
Matley Wood campsite is a seamless mix of forest and smaller open spaces. With a modest 70 pitches hugged by trees, this secluded site offers a compellingly beautiful woodland experience.

Follow one of the many paths and cycle routes leading straight from the campsite and you'll soon be absorbed by the forest and its charm.

Please note: This is a limited facility site with no toilets or showers, so your own chemical toilet is essential.

Please check in at Denny Wood.

New Forest ponies and livestock roam freely at this site.



Site Tel: 02380 293144 SiteSeeker Map Grid Ref: X8 SatNav POI: 50.865636, -1.534645

**Sites Open:** 02/04/20 – 28/09/20

Pitches: 70

G SP 🗸 🕍 💥

#### Your natural habitat



## Ocknell

New Forest, Fritham, Hampshire SO43 7HH

Ocknell campsite is located in a quiet expanse of heathland in the northern part of the New Forest and offers good hardstanding pitches and shelter.

Paths take off in all directions, weaving through the site and in and out of the trees, creating an almost secret garden-like feel to the site.


Please note: This is a limited facility site; there are toilets but no showers.

New Forest ponies and livestock roam freely at this site.



Site Tel: 02380 812740 SiteSeeker Map Grid Ref: X8 SatNav POI: 50.90692, -1.64203

**Site Open:** 02/04/20 – 28/09/20









## Longbeech

New Forest, Fritham, Hampshire SO43 7HH

Longbeech is surrounded by beautiful open clearings overlooked by ancient beechwood and is often visited by New Forest ponies and deer.

Hugged by grand and ancient trees that stand proudly throughout the site, Longbeech campsite delivers the feeling of complete isolation from the outside world.

Please note: This is a limited facility site with no toilets or showers, so your own chemical toilet is essential.

Please check in at Ocknell.

New Forest ponies and livestock roam freely at this site.



Site Tel: 02380 812740 SiteSeeker Map Grid Ref: X8 SatNav POI: 50.914578, -1.649765

Site Open: 02/04/20 - 28/09/20

Pitches: 200

G SP 🗸 🕍 💥



### **Postern Hill**

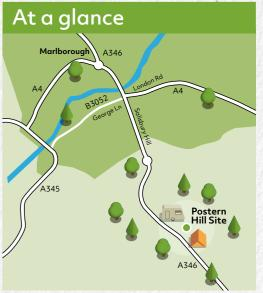
Savernake Forest, Marlborough, Wiltshire SN8 4ND

Postern Hill is situated within the stunning SSSI-designated Savernake Forest, a perfect site for a 'get away from it all' break and ideal for walking, cycling and exploring the forest's diverse flora and fauna.

Full of oak, beech and sweet chestnut trees, the forest boasts the largest beech avenue in Britain, which was planned by Capability Brown.

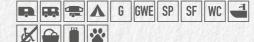
A choice of supermarkets are just a stroll away, and walking a little further will take you into the picturesque market town of Marlborough, which offers a range of shops, restaurants and pubs.

Please note: There is a toilet block, but no showers; however there is a leisure centre just 1.5 miles away that provides showers at a reasonable price for campers.



Site Tel: 01672 515195 SiteSeeker Map Grid Ref: W8 SatNav POI: 51.40972, -1.717998

Site Open: All year Pitches: 170



#### Your natural habitat



#### **Bracelands**

Forest of Dean, Bracelands Drive, Coleford GL16 7NP

Sitting on the edge of the Forest of Dean, with stunning panoramic views of the countryside, this spacious site offers additional hardstanding electric pitches, a reception building and amenity blocks. Bracelands also has five camping pods, allowing for camping with protection from the elements all year round.

The site has easy access to scenic walks and cycle paths with the River Wye just a 35-minute walk away. Along the river you'll find the idyllic village of Symonds Yat, perfect for a lunch break. Coleford market town is just a five-minute drive from the site and there are also a number of village inns nearby.

Open all year round, Bracelands makes for the perfect camping getaway, whatever the season.

Please note: Bracelands has a separate rally field that can be booked for large organised groups.



Site Tel: 01594 837258 SiteSeeker Map Grid Ref: V7 SatNav POI: 51.812785, -2.624735

Site Open: All year Pitches: 520





#### Your natural habitat



## **Sherwood Pines**

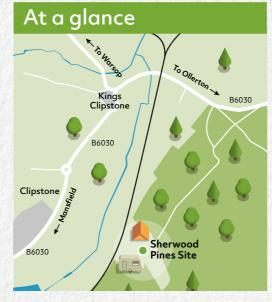
Kings Clipstone, Nottingham NG21 9JL

Brand new for 2020, our Sherwood Pines campsite is nestled in the heart of Sherwood Forest, bordered by beautiful ancient woodland and an array of flora and fauna.

Great for families, our new campsite is perfectly located, with numerous walking and cycling routes available to explore close by. The site will be an excellent base, within walking distance to many activities including adventure playgrounds, Go Ape!, picnic areas and bike hire.

Sherwood Pines will be a full facility campsite, suitable for all forms of camping throughout the year.

Currently under construction, we expect bookings to be open early 2020, and the site open to the public from mid spring. Please keep an eye on our website or social media for full details and updates.

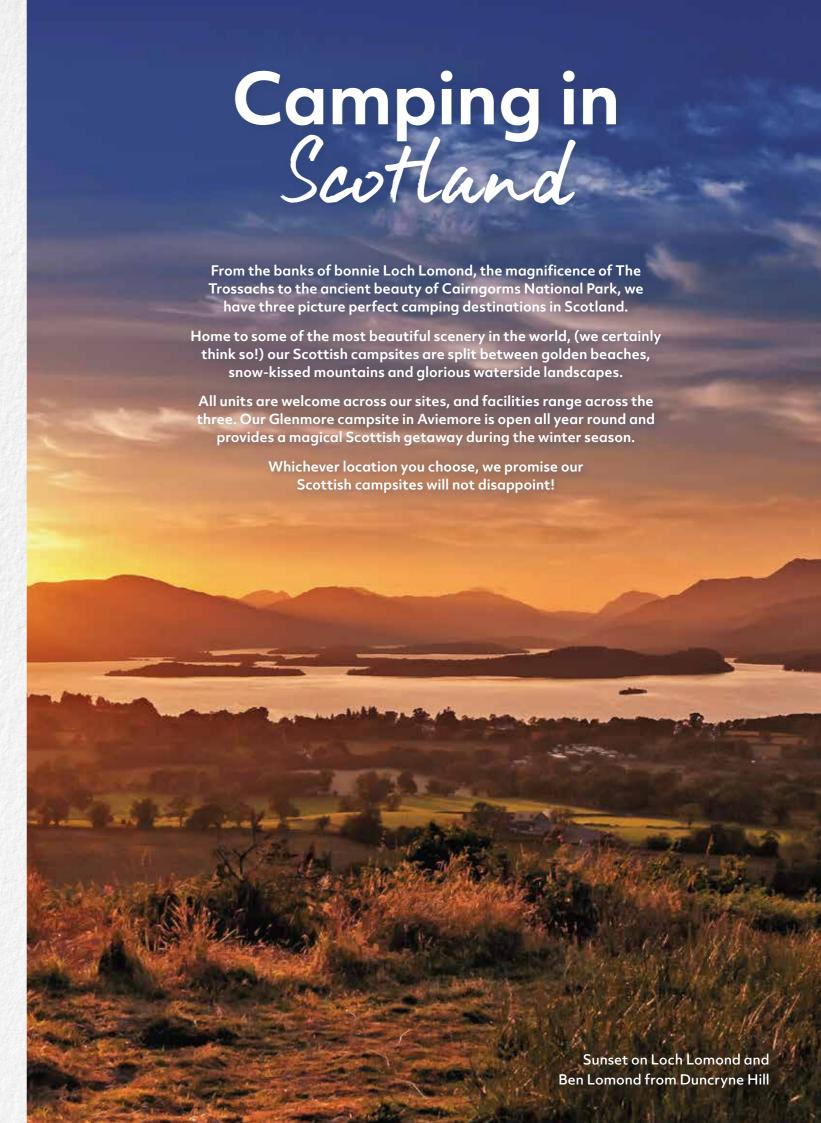


**Site Tel:** 024 7642 3008 **SatNav POI:** 53.175594, -1.086087

#### Site Open:

Please see website for details

<b>P P</b> 4	A	Λ	G	GWE	HWE	WC	
1 6	1			/II\	MHS	<b></b>	台







#### Glenmore

Aviemore, Inverness-shire PH22 1QU

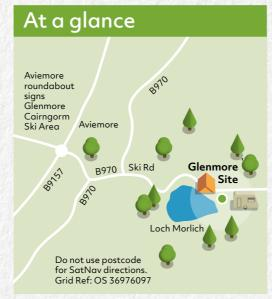
Situated in the heart of the Cairngorms, Glenmore is a truly spectacular campsite offering access to the exquisite beaches of Loch Morlich and close to an ancient Caledonian pinewood forest.

At any time of year Glenmore is the perfect setting – whether you are looking for a winter skiing holiday, or a more relaxing back to nature camping experience. It is rich in wildlife and there are many picturesque walks and trails directly accessible from the site.

The Cairngorms National Park is a mecca for outdoor enthusiasts with a range of sporting activities. The charming town of Aviemore is just a 15-minute drive away and provides an excellent base for outdoor activities.

Please note: Please follow the signs for the Cairngorm Mountains and do not use the postcode SatNav directions.

Refer to our map for specific location.



Site Tel: 01479 861271 SiteSeeker Map Grid Ref: J5 SatNav POI: 57.167368, -3.694239

Site Open: All year Pitches: 206

b #		Λ	G	GWE	HS	HWE	SP	SF
WC 📥	-1	Ł	8		0	MHS	<b>W</b>	



#### Cashel

Loch Lomond, Cashel, Rowardennan, Glasgow G63 0AW

An open campsite located right on the shores of the famous Loch Lomond with unrivalled views of the peaceful loch and the lush surroundings of the Queen Elizabeth Forest Park. A perfect base for exploring the loch's many small islands as boats can be rented nearby and launched directly from the shore.


There are many enchanting footpaths in and around the site with the West Highland Way passing the entrance. Nearby attractions include Lomond Shores at Balloch, which has its own Sealife Centre.



Site Tel: 01360 870234 SiteSeeker Map Grid Ref: M4 SatNav POI: 56.11245, -4.58117

**Site Open:** 01/03/20 – 19/10/20

B	-	Λ	G	HS	HWE	SP	SF	WC
	Ł	Ħ		<u> </u>	MHS		!	≋
/II\	曲	1	<b>*</b>					

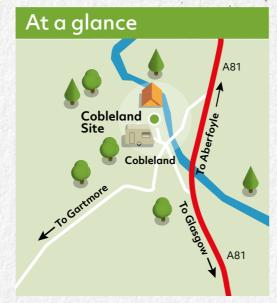


# Cobleland

The Trossachs, Station Road, Gartmore, Stirlingshire FK8 3RR

The site sits within the Queen Elizabeth Forest Park and is adjacent to Loch Ard Forest, which provides 21 miles of picturesque forest tracks. The River Forth runs shallow and is the ideal place for children to practise fishing, and the site sells fishing permits for the more experienced further up the river.

Aberfoyle village, lying inside the Lomond and Trossachs National Park, is just a 20 to 30-minute walk away. Stirling is a 20-minute drive away with Glasgow a little further afield at 45 minutes.



**Site Tel:** 01877 382392 **SiteSeeker Map Grid Ref:** M5 **SatNav POI:** 56.158363, -4.366124

**Site open:** 02/04/20 – 19/10/20

	WE HS HWE SP SF
WC 1 4 4 [	MHS MHS
•	

